



Presented to the Cobb County Board of Commissioners May 22, 2017

Facilities, Eddie Canon, Support Services Director
Information Services, Sharon Stanley, Director
Public Safety, Sam Heaton, Director
Parks, Recreation, and Cultural Affairs, Jimmy Gisi, Director
Transportation, Jim Wilgus, Director

Quarterly Update





- Actual
- Projected

\$173,457,428

\$155,029,696

0 50 100 150 200

in millions

Exceeded projected receipts by \$18,427,732 (+11.9%)

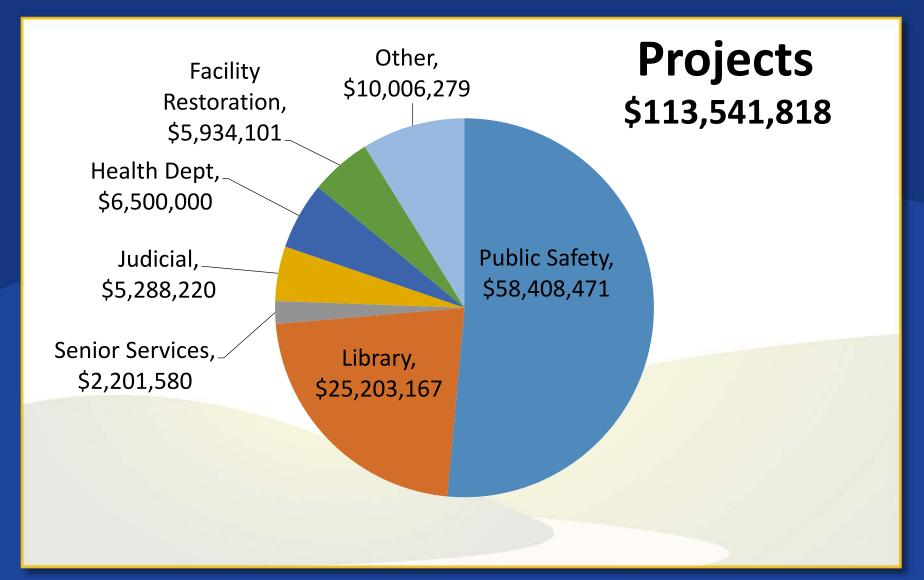


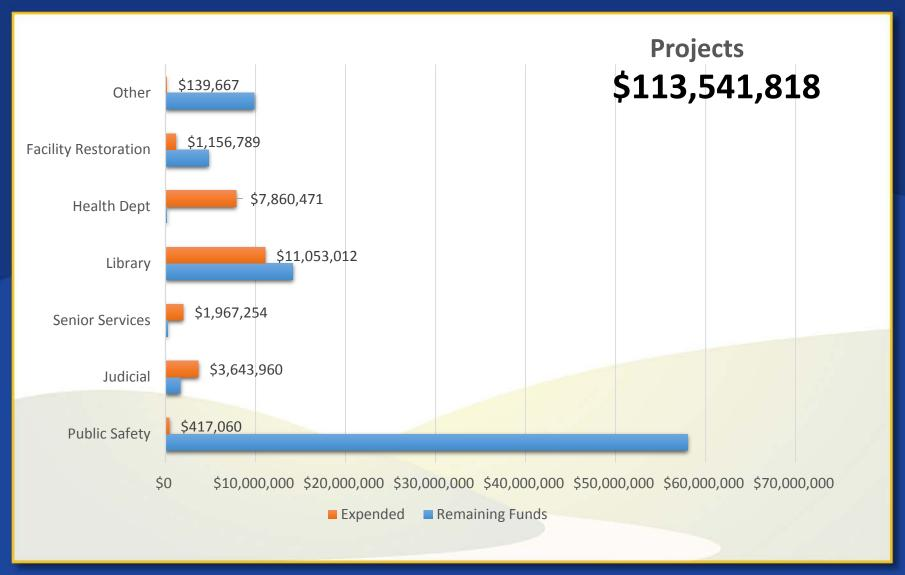


FACILITIES

Eddie Canon, Support Services Director

SPLOST Update
BOC Work Session – May 22, 2017





- **Public Safety** \$417,060
 - 911 Offices
 - Fire Stations
 - Police Precincts
- **Judicial-** \$3,643,960
 - State Court
 - Superior Court
 - Magistrate Court
- **Senior Services-** \$1,967,254
 - Freeman Poole
 - North Cobb Senior Center

Library - \$11,053,012

- Gritter
- Switzer
- East Marietta

Health Department- \$7,860,471

- Smyrna
- Marietta
- Acworth
- Austell

Facility Restoration - \$1,156,789

County Wide

Other - \$139,667

County Wide

PROJECTS COMPLETED:

Animal Control Incinerator – \$194,600

Superior Ct Clerk Records Room – \$818,640


Marietta Health Department – \$1,832,905

South Cobb Government Center - \$154,864





Magistrate
Court
relocation \$732,545
expended
to date





East Marietta
Library and
Cultural
Center \$10,988,377
expended to
date





State Court Chiller installation \$122,000

Construction Projects for 3rd Quarter 2017

LIBRARIES

East Marietta interior finish installation; programming at Kennesaw/Acworth Library

OTHER

Medical Examiner project in design; Fleet project out to bid

JUDICIAL

Magistrate Ct demolition and interior wall rebuild; State Court revolving door installation

SENIOR SERVICES

North Cobb Senior Center slab to be poured PUBLIC Acworth/Kennesaw slab and wall installation;
HEALTH Smyrna wall reframing

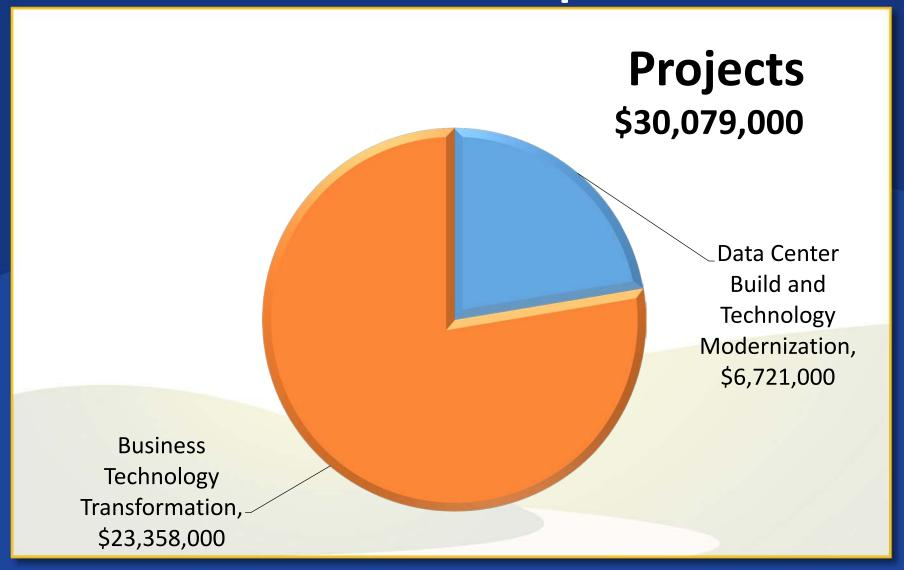


Technology Improvements

Sharon Stanley, Director

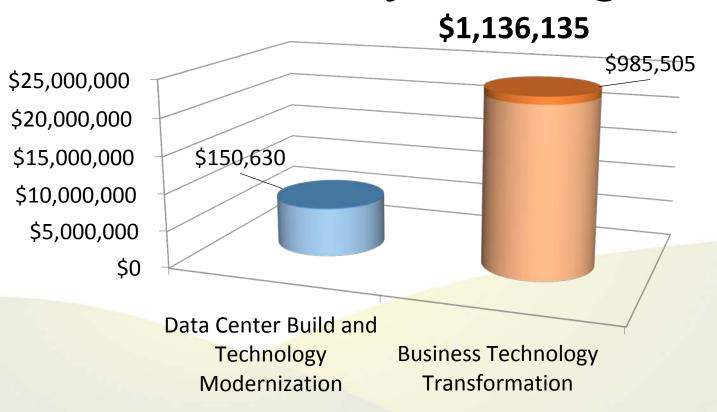
SPLOST BOC Work Session May 22, 2017

2016 SPLOST – Technology Improvements



2016 SPLOST – Technology Improvements





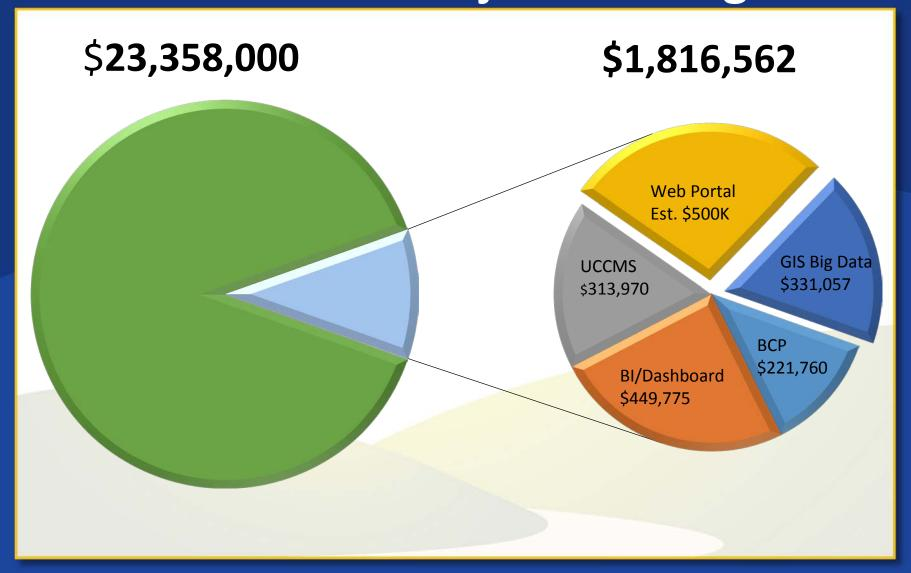
Business Technology Data Center Build and Technology Modernization



Projects Completed

- Expandable Storage System
 - \$150,630
 - Installed in Data Center; will move to new Data Center

2016 SPLOST – Business Technology Transformation - Projects in Progress



Business Technology Transformation



Unified Court Case Management System

- Partially Funded by SPLOST 2016 (\$2M of SPLOST funding). Committed to date: \$313,960
- National Center for State Courts (NCSC) has begun interviewing, gathering and reviewing requirements with users.
 - Requirements gathering interviews completed and review in progress for:
 Magistrate Court
 State Court Administration
 State Court Clerk
 - Interviews coming up in June:
 Superior Court Administration
 Probate Court
- Target date to issue RFP Jan 2018

Business Technology Transformation



Business Continuity Plan (BCP)

- Bold Planning partner vendor for development, application, and hosting of the Continuity Plan- \$221,760
- Project kickoff with vendor, IS, and EMA was held on April 4th
- EMA and IS will be meeting with the vendor throughout May to finalize deliverables and set up initial application for department requirements gathering.
- June 20-21 Bold Planning will meet and brief Departments and Elected Offices (who will be contributing to BCP).

Business Technology Transformation



Business Intelligence/Dashboarding Tool

- Digital E-Government initiative to expand on-line services \$449,775
- Insurance documents sent back last week to vendor for additional endorsements and changes
- June kick off with initial departments

Business Technology Transformation



Web Portal

- E-Government initiative in collaboration with Communications Department
- Committee reviewing proposals and attending demo's this month. We have some outstanding submittals.
- Expect to bring proposal and vendor selection to the BOC in June.

Facilities Improvements



GIS Big Data

- Integration and analysis of large volumes of data from outside sources with County's enterprise GIS
 - WAZE (Google traffic app)
 - AVL contractors (Rocket, Sprint, Verizon)
- https://www.youtube.com/watch?v=pcb8IYvOXDc
- Authorize procurement of professional services, hardware, and software - \$331,057 - present to BOC tomorrow night

Facilities Improvements



Building Security, Emergency/Life Safety Upgrades

- \$5-million in Property Management's SPLOST
- Installation of security/access systems in Purchasing Department and Superior Court Parking Deck
- Upcoming install 3 emergency call stations in Superior Court parking deck estimated cost \$12,000

Facilities Improvements



Building Security, Emergency/Life Safety Upgrades

- Goal to migrate to single enterprise video surveillance and access control system with single access card for all facilities
- RFQ issued to pre-qualify vendors to provide design, installation, and maintenance for enterprise system
- Proposal received from 5 firms; 3 to be pre-qualified
- Estimated cost to add departments/facilities \$3-mil





DEPARTMENT OF PUBLIC SAFETY

SAM HEATON, DIRECTOR







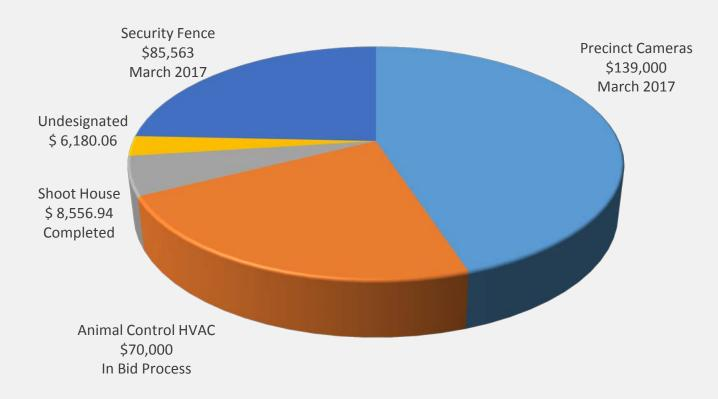


Cobb County 2011 SPLOST

Facilities, Parks & Transportation



Excess Collection Revenue



\$ 309,300.00



Current Projects

✓ New Radios

Water Dept. May 2017 \$ 13,404,011 (14,000,000)





✓ Radio Towers

Camp Highland – Contract Review Bartow – Land Acquisition (\$6,000,000)



Current Projects



✓ Mobile Command Unit

Frontline Communications
Delivery August 2017
\$1,443,957.68 (\$1,500,000)

✓ Fire Station Alerting

June 11, 2017

\$ 945,000 (\$945,000)





Current Projects

✓ Police Headquarters

Needs Assessment Completed January 2017 Looking at alternative properties \$ 118,140 (\$ 16,000,000)





✓ Training Center

\$ 104,320 (\$23,300,000)



Current Projects

✓ Fire Station # 29

Cumberland, Land Acquisition (\$4,368,471)





Fire Station # 1
Mableton, Late 2017 Start
(\$ 3,300,000)



Current Projects

✓ Fire Station # 7

Hurt Rd. & Hicks Rd. Land Acquisition (\$ 3,900,000)



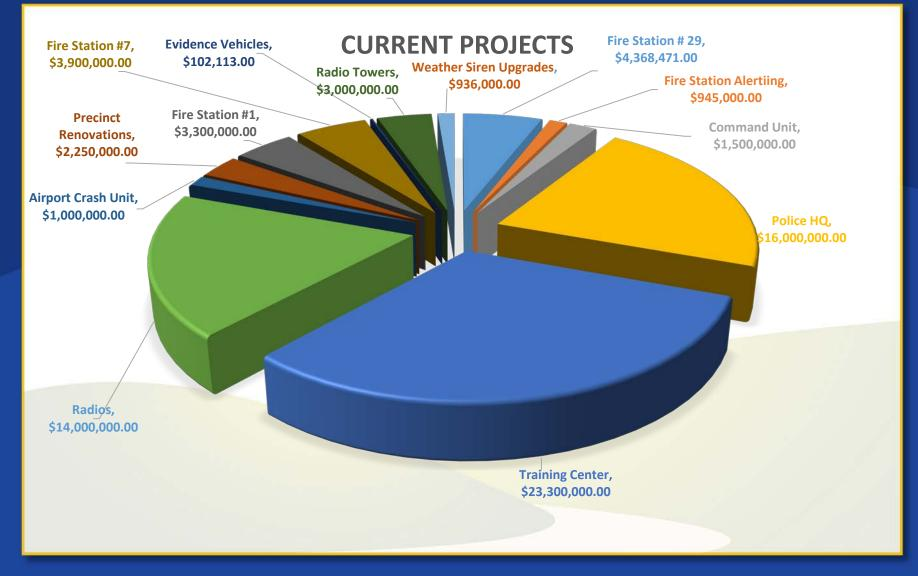
COBB COUNTY
INTERNATIONAL AIRPORT
- MCCOLLUM FIELD -



✓ Airport Crash-Fire Truck

Completing Specs, Delivery 2018 (\$1,000,000)







Future Projects

✓ Police Precinct Renovations
(\$2,500,000)





✓ 2 New Police Evidence Vehicles

(\$102,113)

✓ Weather Sirens Technology
Scheduled 2018
(\$ 936,000)







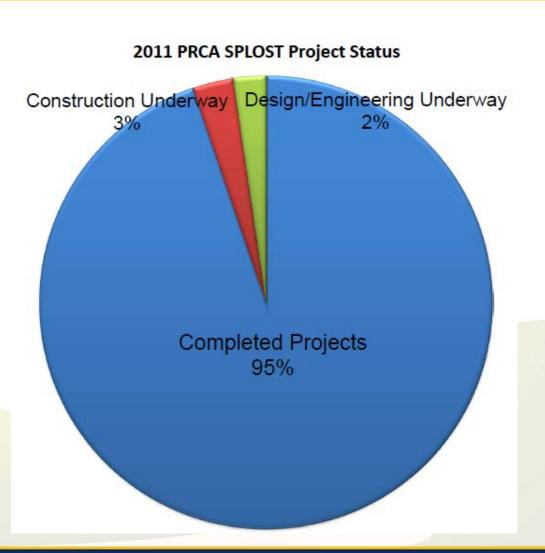
Parks, Recreation & Cultural Affairs Jimmy Gisi, Director

Quarterly Update



P.A.R.K.S. 2011 SPLOST Project Status:

172 Projects in 50 Parks



Quarterly Update



P.A.R.K.S. 2011 SPLOST

Cato Nature Center / Bartlett Property Dam Repairs – Contract Awarded

- ✓ Construction Budget: \$561,222.00
- **✓ Contractor: W.E. Contracting Company**
- ✓ Designer: Cobb County Stormwater Mgt.





Cato Outlet Structure

Bartlett Lake and Dam

Quarterly Update



P.A.R.K.S. 2011 SPLOST Wild Horse Creek BMX Track - COMPLETE

Construction Budget: \$598,822.00

Contractor: W.E. Contracting, Inc.

2017 USA BMX Dixieland Nationals Pro Series April 28 – 30, 2017

812 Competitors

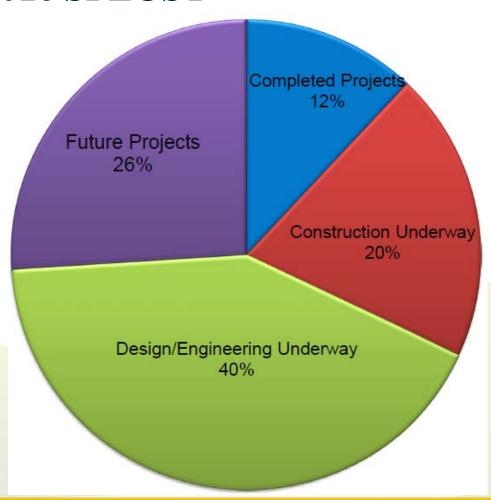
- o 35 States
- o 6 Countries



Quarterly Update



P.A.R.K.S. 2016 SPLOST



Quarterly Update



P.A.R.K.S. 2016 SPLOST

Paving Projects - Underway

- ✓ Pavement and Drainage Repairs in Parking Lots, Access Roadways
 - +/- 15 Parks Prioritized
 - o 6 Projects Complete
 - Wild Horse Park
 - Clarkdale Park
 - Powder Springs
 - o Oregon Park
 - Big Shanty Park
 - Sweetwater Park
- ✓ Contractor: Bartow Paving
- ✓ Budget: \$3,298,946.43



Big Shanty Park

Quarterly Update



P.A.R.K.S. 2016 SPLOST

Paving Projects - Underway

✓ Contractor: Bartow Paving

✓ Budget: \$3,298,946.43





Example: Sweetwater Park

Quarterly Update



P.A.R.K.S. 2016 SPLOST

Paving Projects - Underway

✓ Contractor: Bartow Paving

✓ Budget: \$3,298,946.43





Example: Wild Horse Creek Park

Quarterly Update



P.A.R.K.S. 2016 SPLOST

Paving Projects - Underway

✓ Contractor: Bartow Paving

✓ Budget: \$3,298,946.43





Example: Oregon Park

Quarterly Update



P.A.R.K.S. 2016 SPLOST

Joint Project - Kennesaw Splash Pad Swift Cantrell Park

- ✓ Contractor: Integrated Construction & Nobility
- ✓ Budget: \$425,770.09
- **✓ Nearly Complete**
- ✓ City takes on all future costs









Quarterly Update



P.A.R.K.S. 2016 SPLOST Jim Miller Park Exhibit Hall

- ✓ Designer: tvsdesign
- ✓ Design Budget: \$725,000.00
- ✓ CM at Risk: Reeves Young
- ✓ GMP Due August, 2017
- **✓** Construction Schedule
 - October 2017 August 2018





Quarterly Update



Pra.MileSP201 O/SPIte/Since Building

✓ Design/Build Contractor: Astra Construction Services, LLC

✓ Budget: \$317,131.82

✓ 40% Complete



Quarterly Update



P.A.R.K.S. 2016 SPLOST

Synthetic Turf Field Conversions

- ✓ Hubert Soccer Complex 4 Fields
- ✓ Mud Creek Soccer Complex 3 Fields
- ✓ Terrell Mill Park 1 Field
- ✓ Designer: Gaskins
- ✓ Design Budget: \$187,700.00
- **✓** Decreased maintenance costs
- **✓** Faster recovery following weather events
 - o Playable several more weeks per year
- ✓ More attractive for large tournaments
 - Economic impacts for local businesses



Example – Mud Creek Soccer Complex

- ✓ Construction / Installation to be bid over summer 2017
- **✓** Construction Budget: +/- \$6,000,000.00

Quarterly Update



P.A.R.K.S. 2016 SPLOST

Additional Project Status

- ✓ Acworth Joint Project, Community Center Design Underway
- ✓ P.A.R.K.S. Office Complex Design/Pre-Construction Underway
- ✓ County Wide Master Plan Interview, Data Collection Phase Complete, Data Analysis Underway
 - o Incorporate 2040 Plan, Senior Services, Trail System Connectivity
- ✓ Mabry Park Construction Documents Submitted for Permitting
- ✓ Green Meadows Preserve Small Restroom and Parking Lot under Design, Historic House investigation underway
- ✓ Johnston's River Line Concepts for access and parking under review

Quarterly Update























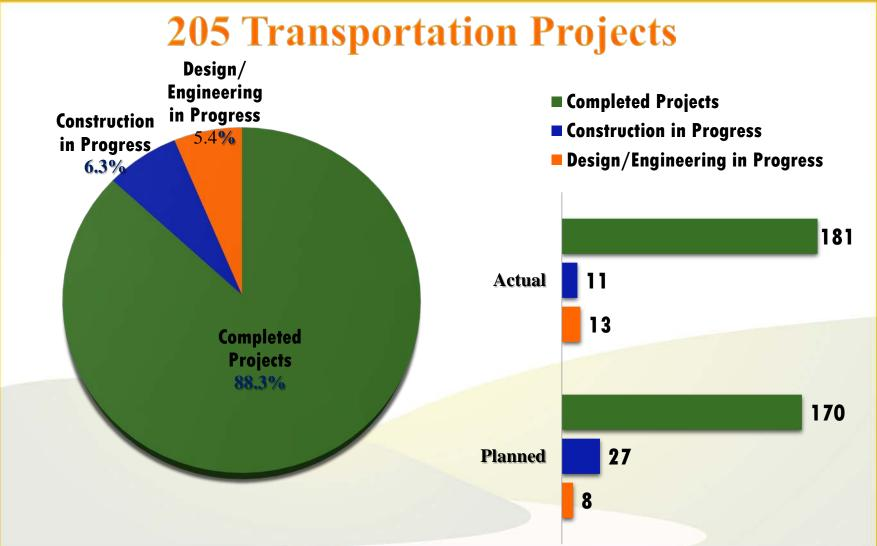




Department of Transportation Jim Wilgus, Director



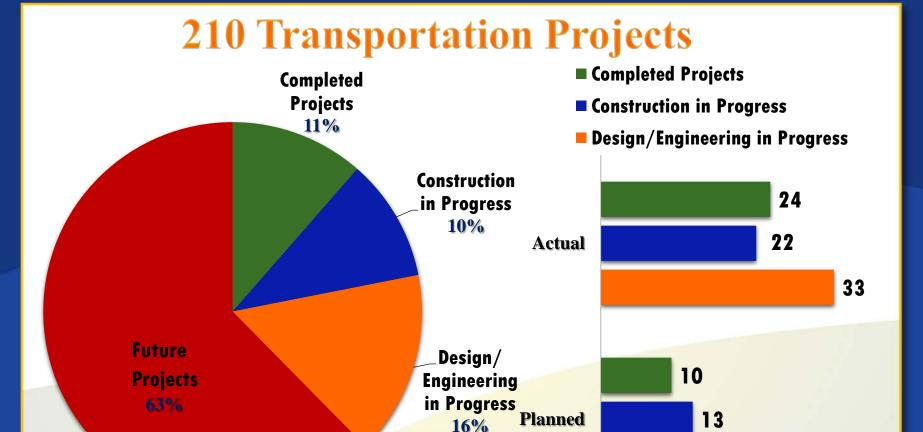




Quarterly Update

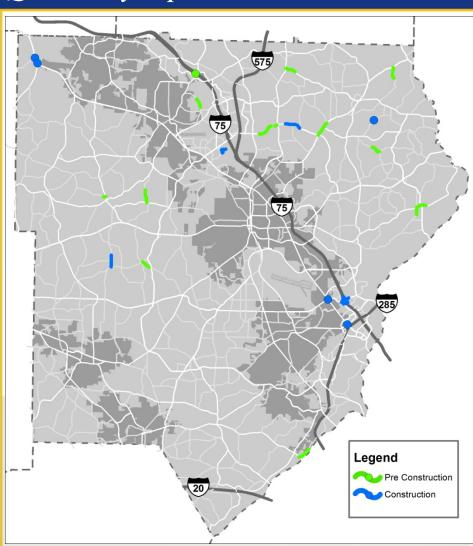


32



Quarterly Update





Currently, there are:

- 13 Projects in Pre-Construction
- 11 Projects in Construction

As of April 30, 2017, DOT has completed 181 - 2011 SPLOST projects

Quarterly Update



Projects in Pre-Construction Phase

- 1) I-75 / Wade Green Rd DDI
- 2) Lower Roswell Road
- 3) River View Road
- 4) Sandy Plains Road
- 5) Woodlawn Drive Sidewalks (include as part of Lower Roswell Road project)
- 6) Wesley Chapel Rd Sidewalks (Spring Mill Dr to Sandy Plains Rd)
- 7) McCollum Pkwy Sidewalks (Ben King Rd to Olympic Lane)
- 8) Atlanta Road Sidewalks (N Church Ln to Plant Atkinson Rd)
- 9) Piedmont Road (west) Sidewalks (Cottonwood Dr to Canton Rd)
- 10) Shallowford Road Sidewalks (Meadow Way to Canton Rd)
- 11) Burnt Hickory Road Sidewalks (Acworth Due West Rd to Due West Elem School)
- 12) Irwin Road Sidewalks (Wilkes Way to Villa Rica Road)
- 13) Gordon Combs Road Sidewalks

Quarterly Update

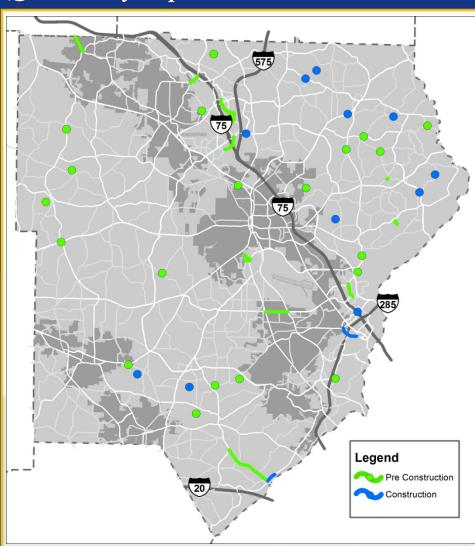


Projects in Construction Phase

- 1) Cobb Parkway at Windy Hill Road
- 2) Cobb Parkway at Dallas-Acworth Hwy (SR92)
- 3) Cobb Parkway at Cedarcrest Road/Awtrey Church Road
- 4) Windy Hill Road DDI
- 5) South Barrett Reliever, Phase 2
- 6) Interstate North Parkway Realignment
- 7) Traffic Signals Upgrades Radar Detection
- 8) Casteel Road Sidewalks (Villa Rica Road to Still Elem School)
- 9) Piedmont Road (East) Sidewalks (Shaw Road to existing sidewalk at RR)
- 10) Hembree Road (Pope High School)
- 11) Cobb Parkway Corridor Queue Jumper Lanes, Phase 1 (US41 @ Windy Hill)

Quarterly Update





Currently, there are:

- 33 Projects in Pre-Construction
- 22 Projects in Construction

As of April 30, 2017, DOT has completed 24 - 2016 SPLOST projects

Quarterly Update



Projects in Pre-Construction Phase

- 1) Brookwood Drive over Clay Branch
- 2) Casteel Road over Sewell Creek
- 3) Mars Hill Road over Allatoona Creek
- 4) Old 41 Hwy Bridge over CSX RR
- 5) Concord Road Covered Bridge
- 6) Pembridge Way Drainage
- 7) Owl Creek Drive Drainage
- 8) Cumberland Parkway Drainage
- 9) Valley Stream Drive Drainage
- 10) Sturbridge Crescent Drainage
- 11) Reading Drive Drainage
- 12) Hicks Road @ Concord Road
- 13) Dallas Hwy @ Lost Mountain Road/Mars Hill Road
- 14) McCollum Parkway @ Ben King Road
- 15) Old Canton Road @ Holly Springs Road
- 16) Post Oak Tritt Road @ Hembree Rd
- 17) Powder Springs Road @ Flint Hill Road/Pine Grove Drive/Deercreek Drive
- 18) Brookview Road at Terrell Mill Road
- 19) Windy Hill Road/Terrell Mill Road Connector
- 20) Windy Hill Boulevard

Quarterly Update



Projects in Pre-Construction Phase

- 21) Town Center/Noonday Creek/KSU Trail
- 22) South Barrett Pkwy Reliever, Phase 3
- 23) Traffic Signal Timing
- 24) Transportation Technology ProjectView Development and Support
- 25) Transportation Technology Cartegraph Update
- 26) Beech Road/Westside Drive
- 27) Cherokee Street (Joint project with Kennesaw)
- 28) Main St (Joint project with Acworth)
- 29) Dickerson Road
- 30) Providence Road Sidewalk
- 31) Mableton Parkway Pedestrian Improvements
- 32) John Ward Rd at Irwin Road (Cheatham Hill Elementary School)
- 33) Terrell Mill Road at Greenwood Trail (Brumby Elementary School/East Cobb Middle School)

Quarterly Update



Projects in Construction Phase

- 1) Little Willeo Rd over Willeo Creek
- 2) Willow Glenn Drive Drainage
- 3) Angelette Drive Drainage
- 4) Smokeridge Court Drainage
- 5) Kehely Drive Drainage
- 6) Maybreeze Road at Shallowford Road Drainage
- 7) Glenn Place at Lucinda Place Drainage
- 8) Johnson Ferry Road at Goldbergs/CVS Pharmacy
- 9) Barrett Pkwy at Chastain Meadows Pkwy
- 10) Windy Ridge Pkwy Bridge Pedestrian Improvements
- 11) ATMS Master Communication Plan Phase 1A
- 12) Cumberland Area Traffic Cameras
- 13) Cumberland Area Dynamic Message Signs
- 14) Cumberland Area Interstate Signs
- 15) Transportation Technology PlanGrid
- 16) Cumberland Boulevard
- 17) Inclement Weather Equipment and Supply Storage
- 18) Discovery Blvd Sidewalk
- 19) Sandy Plains Rd at Davis Rd (Mountain View ES)
- 20) Resurfacing 2017-1 Thoroughfares LMIG
- 21) Resurfacing 2017-2 Local Roads South
- 22) Resurfacing 2017-3 Local Roads North

Quarterly Update



Project Highlights Wade Green Diverging Diamond Interchange



- Reconfiguration of Wade Green Road and I-75 to a Diverging Diamond Interchange (DDI)
- District 1 & 3; Estimated Project Cost approximately \$4.9 M
- (SPLOST \$3.3 M and GDOT \$2.0 M)
- Design/Build Team: Infrastructure Consulting & Engineering (ICE) and Baldwin Paving
- ICE/ Baldwin Paving issued Notice to Proceed May 2016
- Construction estimated to start in summer 2017

Quarterly Update



Project Highlights Sandy Plains Road Safety and Operational Improvements



- Safety & Operational improvements along Sandy Plains Road between East Piedmont Road and Ebenezer Road
- District 3; Estimated Project Cost approximately \$7.2 M
- Michael Baker International Inc. issued Notice to Proceed August 2013
- Construction estimated to begin late 2017

Quarterly Update



Project Highlights South Barrett Parkway Reliver Phase 3



- This project adds a 4-lane divided road from South Barrett Reliver Ph. 2 over I-75 to Roberts Ct & widening Roberts Ct to a 4-lane divided Rd to Barrett Pkwy.
- District 3; Estimated Project Cost approximately \$30.4 M; Partnership with TCCID (funds obligated to date for design \$120K) & GDOT
- Design consultant ARCADIS issued Notice to Proceed June 2016
- Construction estimated to begin late 2020 (contingent upon funding being identified, submitted request to ARC for federal funds consideration)

Quarterly Update



Project Highlights Windy Hill/ Terrell Mill Road Connector

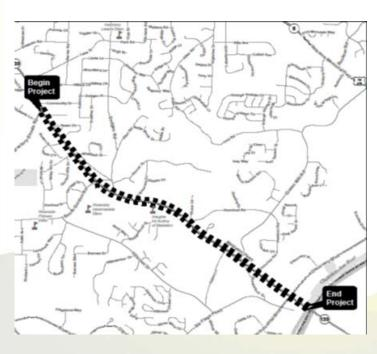


- Construction of a new 4-lane roadway, parallel to I-75, connecting Windy Hill Road with Terrell Mill Road to alleviate congestion on Windy Hill Road and Powers Ferry Road.
- District 2; Estimated Project Cost approximately \$30 M (SPLOST \$18.0 M and GDOT \$12.0 M)
- HNTB Corporation issued Notice to Proceed July 2016
- Construction estimated to begin late 2019

Quarterly Update



Project Highlights Mableton Parkway Pedestrian Improvements



- Construction of a 10 foot wide trail on the westside of Mableton Parkway and 5 foot wide sidewalk on the eastside of Mableton Parkway from Discovery Boulevard to Factory Shoals Road being approx. 2.4 miles.
- District 4; Estimated Project Cost approximately \$5.2 M
- American Engineers issued Notice to Proceed February 2016
- Construction estimated to begin 2018 (if GRANT awarded CST to move out to at least to 2019)

Quarterly Update



Project Highlights I-20 Eastbound Ramps at Riverside Parkway



- Safety and Operational improvements consisting of turn lanes, signal installation, sidewalk, way-finding signage and realignment of South Service Road. Project limits South Service Road to Riverside Parkway.
- District 4; Estimated Project Cost approximately \$5.6 M (Funding SPLOST & \$1.6 M GTIB Grant)
- Lowe Engineers, Inc. Consultant Service Agreement approved March 2017
- Construction estimated to begin 2019

Quarterly Update



Project Highlights John Ward Road at Irwin Road & Cheatham Hill Elem.



- Construction of a roundabout to replace existing 3-legged intersection. Add left turn lane just north of the intersection at the main driveway for Cheatham Hill Elementary School.
- District 1; Estimated Project Cost approximately \$1.4 M
- CALYX Engineers issued Notice to Proceed January 2017
- Construction estimated to begin Fall 2017

Quarterly Update



Project Highlights Dallas Highway at Lost Mountain Road/ Mars Hill Road



- Intersection improvement at Dallas Highway at Lost Mountain Road/ Mars Hill Road including turn lane modifications.
- District 1; Estimated Project Cost approximately \$2.5 M (Requesting Quick Response Funds from GDOT; should know about award summer 2017)
- Kimley-Horn and Associates, Inc. issued Notice to Proceed August 2016
- Construction estimated to begin Fall 2017

Quarterly Update



Project Highlights Old 41 Highway over CSX Railroad



- Working jointly with the City of Marietta to replace the bridge over CSX Railroad.
- District 3 Estimated Project Cost approximately \$7.4 M (50% split between County and City)
- AECOM Technical Services Inc. issued Notice to Proceed February 2017
- Construction estimated to begin late 2018

Quarterly Update



Project Highlights Cobb Parkway at Dallas Acworth Highway (SR92)

- Project scope includes:
 - Add left turn lane on Cobb Pkwy NB to SR 92 WB
 - SR 92 widening
 - Upgrade traffic signal
 - Pedestrian safety improvements
- Contractor: Baldwin Paving
- Contract amount: \$2.6 M (GDOT funding \$2.3 M)
- Construction contract awarded March 2017 (Awaiting GDOT NTP)
- Construction completion Summer 2018



Quarterly Update



Project Highlights Cobb Parkway at Cedarcrest Road/Awtrey Church Road

- Project scope includes:
 - Add left turn lane on Cobb Pkwy NB to Cedarcrest Rd WB
 - Pedestrian safety improvements
- Contractor: Baldwin Paving
- Contract amount: \$372 k (GDOT funding \$372 k)
- Construction Contract awarded April 2017 (Awaiting GDOT NTP)
- Completion Spring 2018

Quarterly Update



Project Highlights Windy Ridge Parkway Bridge Pedestrian Improvements

- Widening of the existing Windy Ridge
 Parkway bridge over I-75 and I-285 ramps
 to provide enhanced pedestrian
 accommodations and green space
- Contractor: Brasfield & Gorrie, LLC
- Contract amount: \$11,368,902
- Safe Passage Intermediate Completion in March 2017
- Final project completion scheduled for Summer 2017





Quarterly Update







Project Highlights Hembree Road at Pope High School

- Safety and Operational Intersection Improvements
 - Construction of roundabout
 - Traffic circulation improvements on the school site
 - Pedestrian access improvements
- Contractor: C. W. Matthews
- Contract amount: \$3.4 M
- Completion Fall 2017

Quarterly Update



Project Highlights Hurt Road Pedestrian Improvements

- Construction of sidewalks on the south side of Hurt Road between Merry Oak Road and existing sidewalk near Light of Hope Presbyterian Church
- Contractor: Glosson Enterprises, Inc.
- Contract amount: \$618 k
- Completion scheduled for Summer 2017





Quarterly Update



Project Highlights South Barrett Reliever, Phase 2

- Thoroughfare Improvements
 - Roundabout construction at Barrett Lakes Blvd and Shiloh Valley Drive
 - Addition of sidewalks and bike lanes
- Contractor: C. W. Matthews
- Contract amount: \$5.4 M
- Construction started May 2016
- Scheduled completion Summer 2018
- Partnership with TCACID





Quarterly Update



Project Highlights Cobb Parkway at I-285 WB/Circle 75 Pkwy/Spring Rd

- Safety and operational improvements
 - Add left turn lane from NB Cobb Pkwy to Spring Road WB
 - Lengthen turn lanes on I-285 WB off ramp
 - Add barrier separated lane from I-285 WB to Circle 75 Parkway
 - Pedestrian improvements
- Contractor: C. W. Matthews
- Contract amount: \$11.2 M
- Project is Substantially Complete





Quarterly Update







Project Highlights Windy Hill Road at I-75 DDI

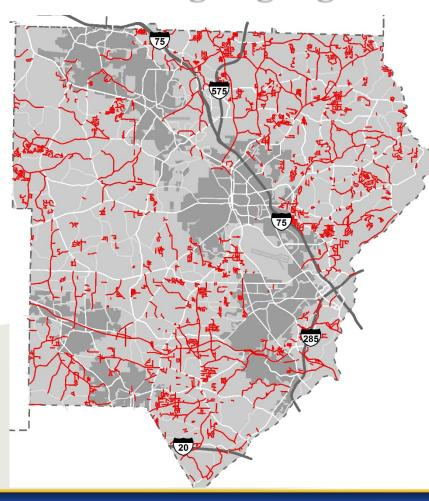
- Reconfiguration of Windy Hill Road at I-75 to a Diverging Diamond Interchange (DDI)
- Contractor: C.W. Matthews
- Contract amount: \$18.5 M
- Traffic shifted to DDI configuration on Feb. 20th
- Final completion scheduled for Summer 2017

Quarterly Update





Resurfacing Highlights



• 2011 SPLOST Resurfacing through April 2017

- Completed 18 contracts valued at \$101.2 M
- 1,404 roads
- 466 miles
- 2016 SPLOST Resurfacing through April 2017
- Bid 5 contracts valued at \$29.1 M
- 312 roads
- 95 miles



Quarterly Update



Next Quarter Planned Activities 2011 SPLOST

3 Projects to be completed

- 1 Thoroughfare project
- 1 Sidewalk project
- 1 Traffic Signal project

4 Construction starts

- 3 Sidewalk projects
- 1 Thoroughfare project

Quarterly Update



Anticipated construction starts

- 1) I-75 / Wade Green Road DDI
- 2) Atlanta Road Sidewalks (N Church Lane to Plant Atkinson Rd)
- 3) Piedmont Road (west) Sidewalks (Cottonwood Drive to Canton Road)
- 4) Burnt Hickory Road Sidewalks (Acworth Due West Road to Due West Elem School)

Projects anticipated to be completed

- 1) I-75 / Windy Hill Road DDI
- 2) Traffic Signal Upgrades Radar Detection
- 3) Casteel Road Sidewalks (Villa Rica Road to Still Elementary School)

Quarterly Update



Next Quarter Planned Activities

11 Projects to be completed

- 6 Drainage projects
- 1 Thoroughfare project 7 Drainage projects
- 3 Traffic Mgt projects
- 1 Intersection project

- **9 Construction starts**
- 1 Bridge project
- 1 Sidewalk project

23 Design/Engineering starts

- 3 Bridge projects
- 3 Intersection projects
- 4 Planning Studies
- 1 Traffic Signal project
- 8 Sidewalk Projects
- 2 Roadway project
- 2 Thoroughfare projects

Quarterly Update



Anticipated design starts

Bridges and Culverts

- 1) Macedonia Road Bridge over Noses Creek
- 2) Powers Ferry Dr Bridge over Rottenwood Ck Trib
- 3) Willeo Road Bridge over Willeo Creek

Intersections

- 1) Acworth Due West Rd at Jim Owens Rd/Mars Hill Church Rd
- 2) Canton Road at Shallowford Road
- 3) Lost Mountain Rd at Midway Rd/Mirror Lake Dr

Thoroughfares

- 1) I-20 EB Ramps at Riverside Pkwy
- 2) Akers Mill Managed Lanes GDOT

Quarterly Update



Anticipated design starts

Planning Studies

- 1) Cobb County Bicycle and Ped Plan Update, Phase 1
- 2) CobbLinc Transit Service Plan
- 3) Surface Transportation Plan Kennesaw Due West Rd and McCollum Pkwy
- 4) Traffic Study Holly Springs Road

Traffic Signals

1) Adaptive Traffic Control System (ATCS) Signal Timing

Roadways

- 1) Canton Road Corridor
- 2) New Macland Road (Macland Road to Arapaho Drive)

Quarterly Update



Anticipated design starts

Sidewalks

- 1) Nichols Road Sidewalks (Antioch Rd to Holland Rd)
- 2) Big Shanty Road Sidewalks (McCollum Pkwy to Chastain Road)
- 3) Beech Haven Trail Sidewalks (Log Cabin Rd to Cumberland Pkwy)
- 4) Windy Ridge Parkway Sidewalks (US 41/Cobb Pkwy to Heritage Ct)
- 5) McPherson Road Sidewalks (Post Oak Tritt Rd to Shallowford Rd)
- 6) Ebenezer Road Sidewalks (Blackwell Rd to Hampton Oaks Bend)
- 7) Bells Ferry Road Sidewalks (Chastain Rd to Estates Landing Dr)
- 8) Bells Ferry Road Sidewalks (Noonday Ck Tr to Lloyd Dr)

Quarterly Update



Anticipated construction starts

- 1) Concord Road Covered Bridge
- 2) Pembridge Way Drainage
- 3) Owl Creek Drive Drainage
- 4) Cumberland Parkway Drainage
- 5) Valley Stream Drive Drainage
- 6) Sturbridge Crescent Drainage
- 7) Reading Drive Drainage
- 8) Cumberland Boulevard Drainage
- 9) Providence Road Sidewalks (Providence Corner Drive to Pine Road)

Quarterly Update



Projects anticipated to be completed

- 1) Willow Glenn Drive Drainage
- 2) Angelette Drive Drainage
- 3) Cumberland Boulevard Drainage
- 4) Smokeridge Court Drainage
- 5) Kehely Drive Drainage
- 6) Glenn Place at Lucinda Place Drainage
- 7) Barrett Pkwy at Chastain Meadows Pkwy
- 8) Windy Ridge Pkwy Bridge Pedestrian Improvements
- 9) Cumberland Area Traffic Cameras
- 10) Cumberland Area Dynamic Message Signs
- 11) Cumberland Area Interstate Signs





Questions & Comments?